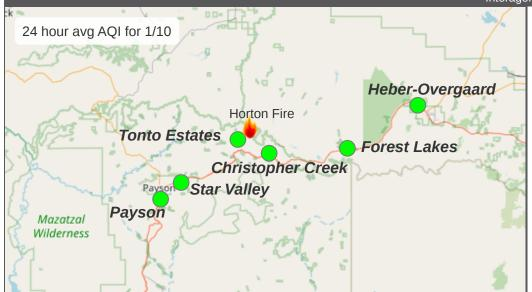


ARA: Mark Struthwolf (mstruthwolf@gmail.com) Issued: 08:14 MST 1/10/25

Interagency Wildland Fire Air Quality Response Program



FIRE

The Horton fire is currently estimated at 8337 acres and is 55% contained. Fire activity for the Horton fire is expected to decrease.

SMOKE

This morning, any minimal residual smoke in Tonto Estates, Christopher Creek, and along Hwy 260 will lift out by 10 am. Smoke will disperse to the south southwest throughout the day due to breezy north northeast winds. No smoke or light smoke impacts to Christopher Creek, Tonto Estates, and Hwy 260. Light downslope winds will occur tonight which will allow any residual smoke to drain through the Horton and Christopher Creeks, otherwise only isolated pockets of smoke.

Forest Lakes GOOD air quality today with north winds.




Payson GOOD air quality.



Star Valley GOOD air quality.

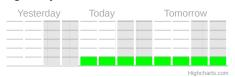
QUALITY INDEX



Tonto Estate Area Isolated pockets of smoke



Christopher Creek Isolated pockets of smoke lifting out by 10:00 a.m.



Heber GOOD air quality.

lifting out by 10:00 a.m.



ACTIONS TO PROTECT YOURSELF LEARN MORE

Hazardous (H)

Everyone should avoid any outdoor activity

Very Unhealthy (VU)

Everyone should avoid all physical outdoor activity

Unhealthy (U)

People within Sensitive Groups should avoid all physical activity

Unhealthy for Sensitive Groups (USG)

People within Sensitive Groups should reduce prolonged or heavy exertion

Moderate (M)

Unusually sensitive individuals should consider limiting prolonged or heavy exertion

Good (G)

None

/IEW ONLINE FOR MORE INFORMATION https://www.wildlandfiresmoke.net

Disclaimer: This forecast is based on fine particulates only; ozone is not included. Forecasts may be wrong; use at own risk. Use caution as conditions can change quickly. See your health professional as needed. Smoke sensitive groups should take appropriate precautions.